DAWSON COUNTY PIVOT IRRIGATED FARM



Total Acres: 119.94 +/-

Irrigated Acres: 110.22 Certified Irrigated Acres Central Platte NRD
Total Cropland: 117.8 acres +/- (21.5 acres in alfalfa)
2020 Real Estate Taxes: \$5,603
Base Acres: Corn 92.89, Soybeans 27.19.
Enrolled in ARC Individual
Well Information Per Registration: Drilled 8/9/1954, 925 GPM, 11FT
Static, Pumping Level, 48FT, Depth 60FT, 8" Column. Well is a submersible. Tenant owns the pivot

Price & Terms: \$529,000 (\$4,410/Acre) 5% Earnest Deposit with the signing of a purchase agreement.

Adam Marshall—Land Broker (308) 455-4410 Adam@AdamMarshallAuction.com

> Adam Marshall Land & Auction, LLC 17675 HWY 30—Kearney, NE 68845

Located: From Interstate I80 exit 248, 2 miles north. Farm is on the west side. From Overton, use the RR/HWY overpass going south. Located at the bottom of the overpass on the west.



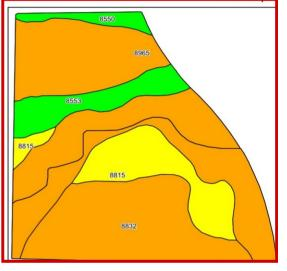
WWW.ADAMMARSHALLAUCTION.COM

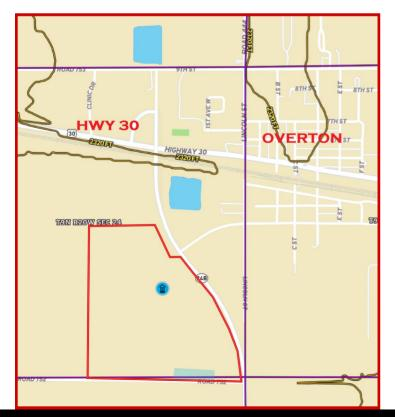
WWW.ADAMMARSHALLAUCTION.COM

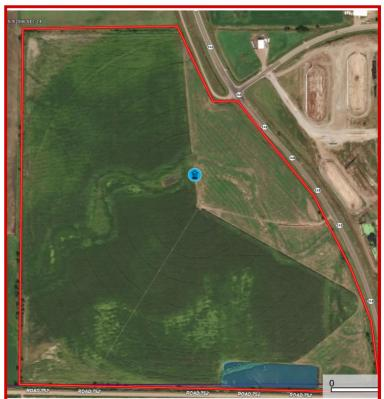












SELLING DIRT, THE RIGHT WAY